The Mystic River Greenway

City of Medford November 30, 2006

MIT Department of Urban Studies and Planning

The Mystic River Greenway

A greenway is a *regional* network that connects:

•Open Space Visibility, identity, easy passage


•Ecology Clean river, diverse landscape/habitat

•People Residents, businesses, institutions

•Recreation Diverse active and passive activities

•**Transportation** Biking, boating, public transport

•Time Past, present, and future



Context



Review of Goals

- Enhance physical and psychological connections to the river
- Establish **identity** to reflect unique history, environment, and character
- Restore ecological integrity
- Engage community in shaping and building the greenway



Objectives

- Propose connections for continuous recreational/commuter path
- Locate opportunities for views, uses, and river access
- Suggest approach for signage system
- Recommend interventions to restore ecology
- Identify models for community partnership and non-profit collaboration



General Recommendations: Solidify Connections


- Collaborate with DCR
- Mystic River Master Plan (June 2007)





General Recommendations: Views, Access, and Uses

- Restore and maintain views to and from river
- Create physical access for waterbased activities
- Involve community in programming uses
 - Playgrounds
 - Picnic areas
 - Gardens
 - Fishing docks
 - Boat launches
 - Cultural events



General Recommendations: Signage System



- Purpose
 - Identity
 - Navigation
 - Education
 - Stewardship
- Process
 - Coordinate with DCR
 - Involve residents, businesses, and organizations
 - Design for low maintenance
 - Consider users
- Content
 - Do not overwhelm with information
 - Consistent and unique image

General Recommendations: Ecology



- **Process**
 - Regional coordination
 - Multi-disciplinary team
 - Involve and educate
- Goals
 - Reduce maintenance
 - Wildlife habitat
 - Control erosion
 - Filter storm water and CSO pollution
 - Moderate flooding
- Diversify landscape
 - Widen and restore riverbank
 - Restore wetlands
 - Replace lawn with meadow
 - Control invasive species
 - Utilize educational/artistic interventions

General Recommendations: Community Partnerships



- Structure
 - Public-private partnership
- Model
 - Emerald Necklace Conservancy
- Potential Partners
 - Adjacent municipalities
 - DCR
 - Chamber of Commerce
 - Meadow Glen Mall
 - Tufts
 - Medford Public Schools
 - Medford Historical Society
 - Mystic River Watershed Association

- Local community groups
- Roles
 - Fundraising
 - Visioning and planning
 - Maintenance
 - Education

Selected Interventions: Auburn Street to Winthrop Street



- Formalize path, signage
- Diversify landscape and reduce maintenance
- Riverbank restoration and views
- 1-2 neighborhood uses







- Formalize path, signage
- Diversify landscape and reduce maintenance
- Riverbank restoration and views
- 1-2 neighborhood uses







- Formalize path, signage
- Diversify landscape and reduce maintenance
- Riverbank restoration and views
- 1-2 neighborhood uses







- Formalize path, signage
- Diversify landscape and reduce maintenance
- Riverbank restoration and views
- 1-2 neighborhood uses











- Maintain pathway
- Wetlands
- Parking lot and canoe launch
- Alleys
- Views and signs
- Neighborhood use







A Plan and Vision for Civic Realm

- Views and signs
- Neighborhood use



- Maintain pathway
- Wetlands
- Parking lot and canoe launch







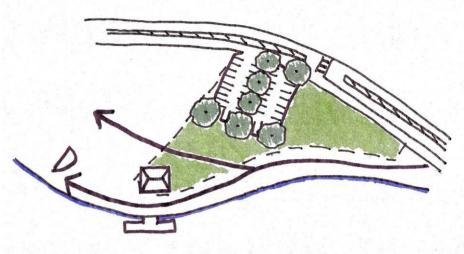


Winthrop St to Medford Square Maintain pathway

- Wetlands
- Parking lot and canoe launch

Selected Interventions:

- Alleys
- Views and signs
- Neighborhood use










- Maintain pathway
- Wetlands
- Parking lot and canoe launch
- Alleys
- Views and signs
- Neighborhood use







- Maintain pathway
- Wetlands
- Parking lot and canoe launch
- Alleys
- Views and signs
- Neighborhood use







- Maintain pathway
- Wetlands
- Parking lot and canoe launch
- Alleys
- Views and signs
- Neighborhood use







Selected Interventions: Clippership Drive



Selected Interventions: Clippership Drive

- New 1.5 acre formal park
- Extend civic life of Square to River
 - Public Art
 - Historical and environmental education
 - Medford Historical Society
 - Cafes and shops
- Public-private partnership
 - DCR conservation easements









- Short-term route
- Long-term route







- Short-term route
- Long-term route







- Short-term route
- Long-term route







- Short-term route
- Long-term route







- Short-term route
- Long-term route







- Short-term route
- Long-term route





Selected Interventions: Riverbend Park





Selected Interventions: Riverbend Park

 Improve signage and wayfinding












- Improve signage and wayfinding
- Reduce lawn
 maintenance
- Restore dock
- Enhance views





- Improve signage and wayfinding
- Reduce lawn
 maintenance
- Restore dock
- Enhance views







- Improve signage and wayfinding
- Reduce lawn maintenance
- Restore dock
- Enhance views







Next Steps...

- Collaborate with DCR on Mystic River master plan
 - Concept due for completion by June 2007
- Form Medford Greenway Committee
 - Citizens, Municipal officials, Institutions, Businesses, Community groups
- Tasks
 - Continue ongoing dialogue with DCR
 - Investigate funding sources
 - Develop public-private partnership organization



