MIT OpenCourseWare http://ocw.mit.edu

11.307 Beijing Urban Design Studio Summer 2008

For information about citing these materials or our Terms of Use, visit: http://ocw.mit.edu/terms.





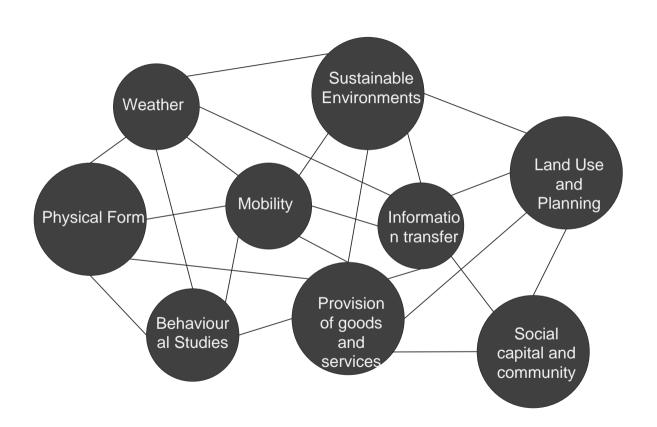
innovating industry

World Expo + Skills District for the 21st century

Li Ye Josh Fiala Zhai Wensi Christine Outram Claire Abrahamse



Design Concepts

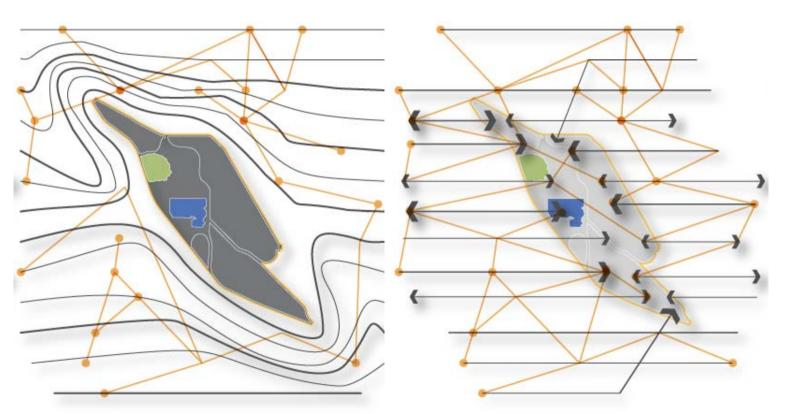


In response to the dynamism of the location of the site our design concept revolves around the following ideas:

- Developing a new conception of value in real estate development through iterative planning.
- Examining the city as a dynamic socio-spatial, economic and political network rather than a static conception of built form.
- Questioning the determinism of large scale master planning and exploring how urban design can become an adaptable process that responds to a rapidly changing urban context.
- Re-imaging industrial processes and providing a dynamic program structure that supportsithighuaMIT

Beijing Urban Design Studio

Principle



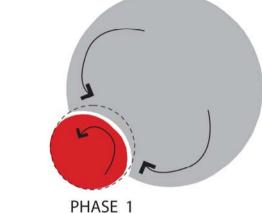
Closed System / Open Network

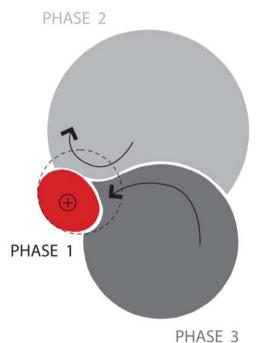
- The city is an everchanging interrelated network. Until now, the Shougang site has been a closed system whose boundaries divide it from the complex network that surrounds it.
- Through this project, we are interested in how we can strategically re-thread the Shougang site back into its surrounding dynamic network over a number of years.



PHASE 2

PHASE 1

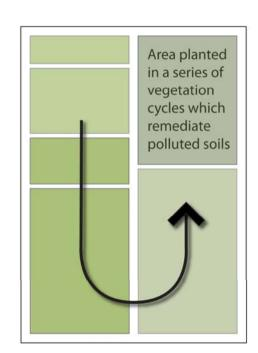


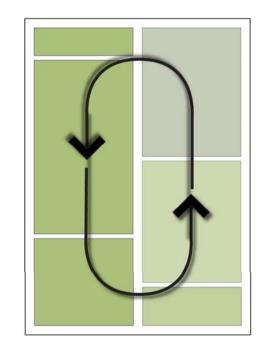


Time in Urban Design & Dynamic Staging

Develop the site in a number of stages - each move is created only once the impact of the previous stages and their relationship with the surrounding urban networks is understood.

Polluted Area





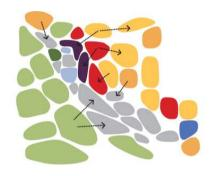
Time in Urban Design & Dynamic Staging

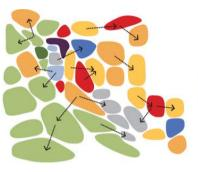
Similar to the concept of Rotational Farming (where a piece of land is subjected to various growing cycles in order to maximize the fertility of the soil for the final crop) we see that different areas of the site may be in cycles of remediation while other places are being developed. This has the potential to provide jobs across the site and does not mean that one area is left dormant until it is time for it to be developed.



Feedback Loops









PHASE 0

new blank sites between green belt and urban

PHASE 1

a "dynamo" to initialize the reaction

PHASE 2

feedback from the urban

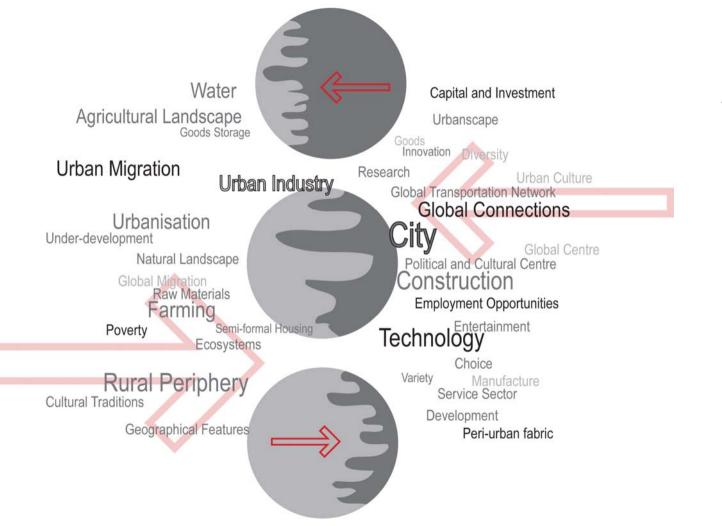
PHASE 3

continuous feedback loops and interlocking reaction

PHASE n

dynamic balance



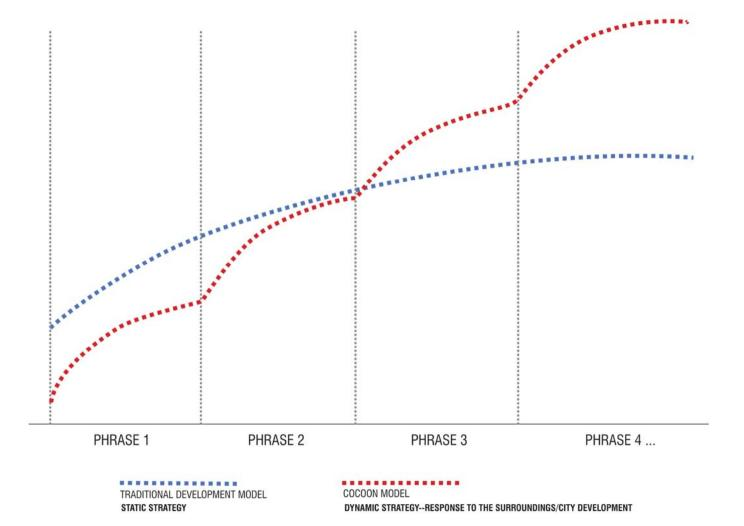


Peripheries

We recognize that this site contains a number of peripheries – both physical and conceptual. Rather than these peripheries being places of real or perceived sociospatial, political, economic and industrial divides; we see these edges as opportunities for the dynamic interweaving of multiple networks. This concept applies on a large site-scale as well as within the site itself and should affect programmatic, social, formal and economic decisions.

TsinghuaMIT

Beijing Urban Design Studio



Restructuring the idea of 'value' in Real Estate
Development – the 'both/and' condition

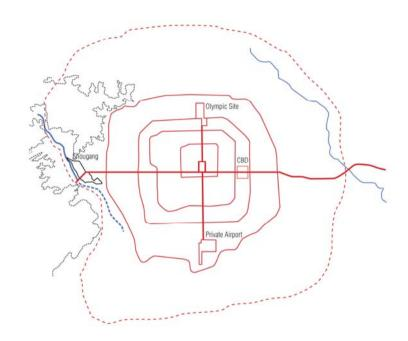
- Value in real estate development has often been focused on quick monetary gain. However, through staging this project and incorporating feedback mechanisms to guide design over time, we can begin to develop value in many more areas including: the building of social capital, ensuring public amenity and the continued rehabilitation of the site.
- We also hope to prove that through working in this way, the long-term monetary gains will be greater than short-term profits.

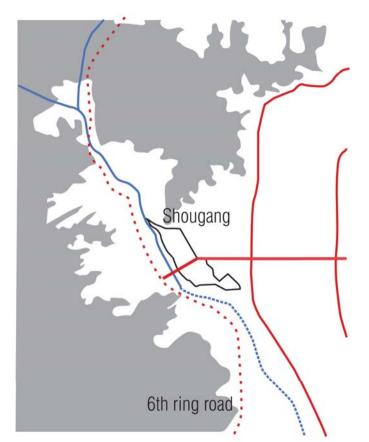
Beijing Urban Design Studio

First moves

Site Context







Site Axis

- End the east west axis at the Shougang site, but continue the connection through to the sixth ring road.
- Finishing the axis in this way:
 - Reinforces the Shougang site as the traditional edge of Beijing
 - Allows the preservation of the urban village fabric at the axis terminus

First moves

Phasing



World Industrial-Innova Exposition site catalyst

Phase 1



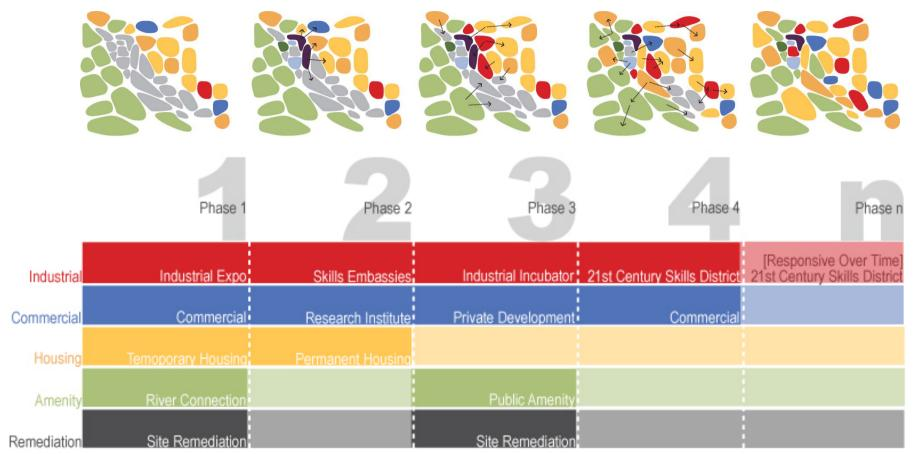
Phase 1

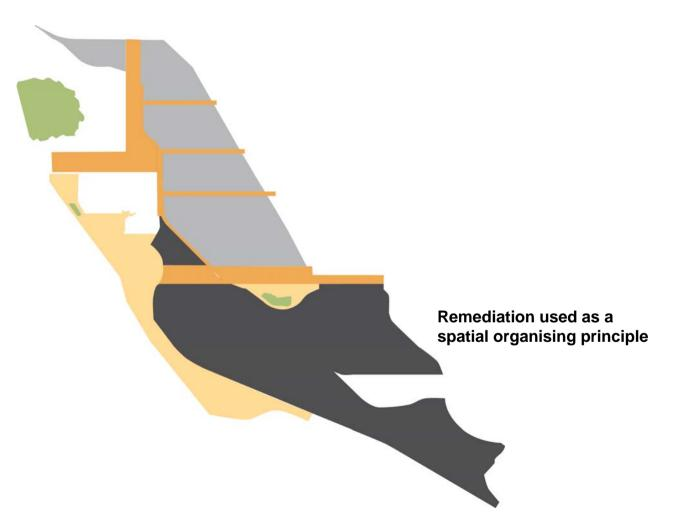


World Industrial-Innovation Exposition

site catalyst







Principles used in spatial organisation and design

- Rethreading Shougang into its surrounding network: peripheries, axes and connections
- Reaction to previous development phases and predicted development conditions outside of the Shougang Site boundary
- Cycles of remediation
- New conceptions of value in real estate: ensuring that there is social as well as economic capital generated at each stage of the project



Beijing Urban Design Studio



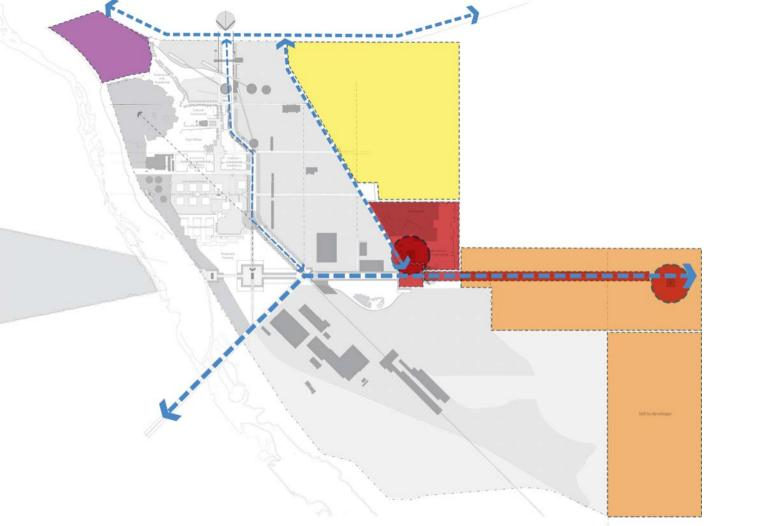
Phase 1: Industrial Innovation Expo

- The finishing of the east-west axis at our site and diverting the east-west axis
- A layering of themed thresholds leading up to the termination point of the East-
- A new gateway in the north of the site that directs traffic past furnace no.1
- New subway and rail stations, as well as internal light-rail and bus systems.
- Creation of a hierarchy of roads, with pedestrian-focused corridors identified within the Expo area.
- Initial Remediation

West Axis

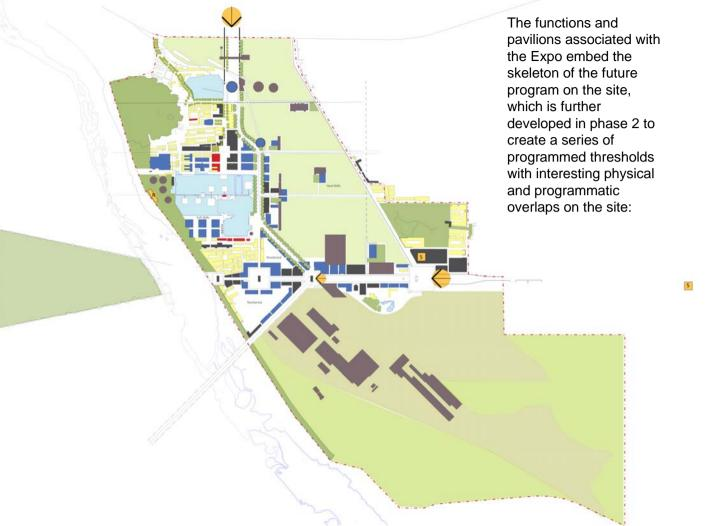
- Revealing the water links between the two lake areas.
- Irrigation channels formally
 establish connections into the
 surrounding urban labric
 Beijing Urban Design Studio





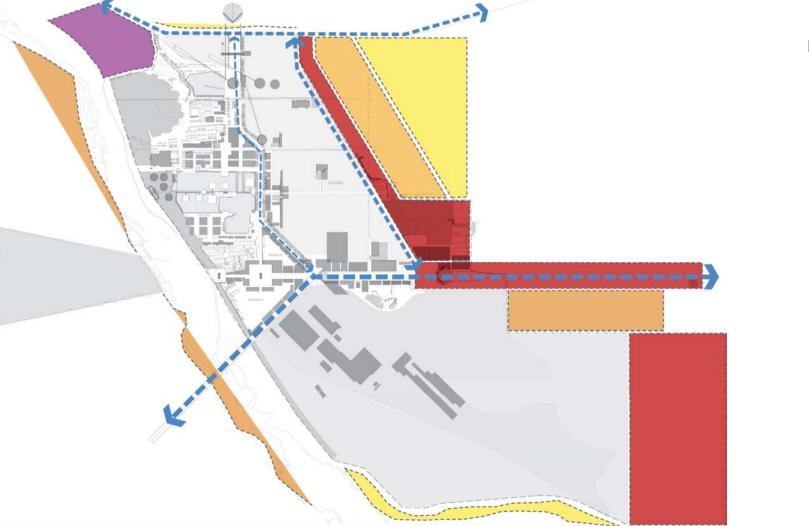
Reaction: Phase 1





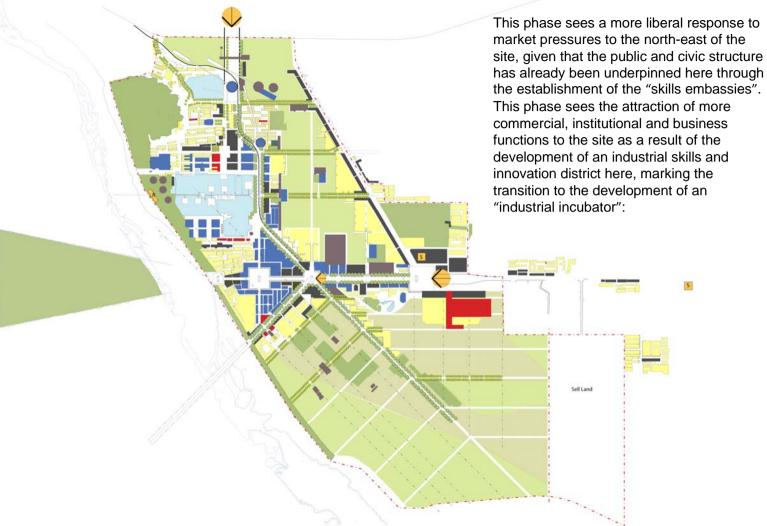
Phase 2: Skills Embassies

- Three distinct districts are created:
 - industrial innovation think tank
 - Platform recreation areas
 - Skills embassies
- This is supplemented by the creation of several new "hard skills" training and lecturing facilities within the protected industrial structures (northern remediation area).
- The housing areas for the Expo are densified
- The north-west edge of the large lake is eroded to increase access to the water.
- The area to the south of the east-west axis enters another cycle of remediation.
- Administrative structures are developed along the east-west axis Peijing Urban Design Studio



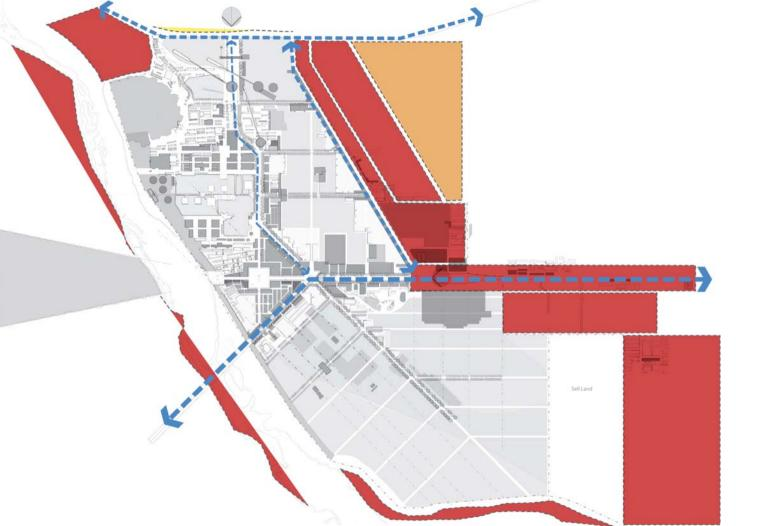
Reaction: Phase 2





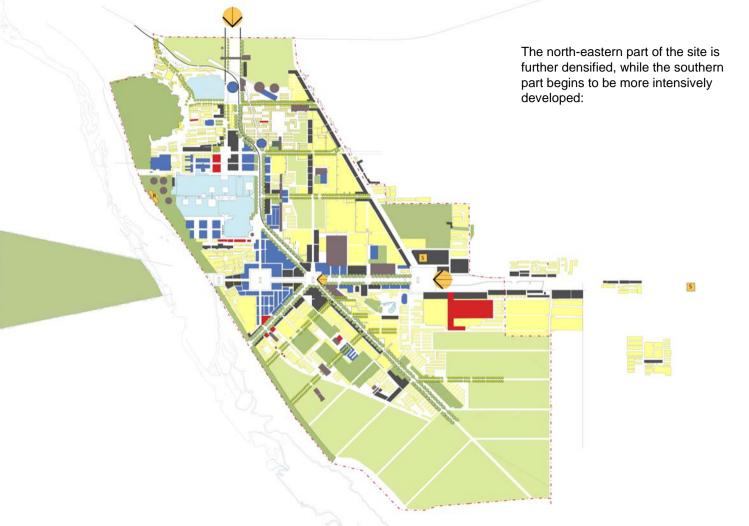
Phase 3: Building on remediation

- A commercial and mixed-use edge is developed along the north-eastern edge of the site,
- Housing is further developed along the central axis of the site, and into the north-eastern section, in order to house the developing community in the area. This development begins to formalize the connections across the site and into the neighboring movement/grid structures. However, a central swath of green remediation space remains at this stage.
- The fabric along the main axis and east-west bridge connection is further developed with housing, commercial and mixed-use fabric.
- The large warehouses/steel rolling plants to the south of the site in the site



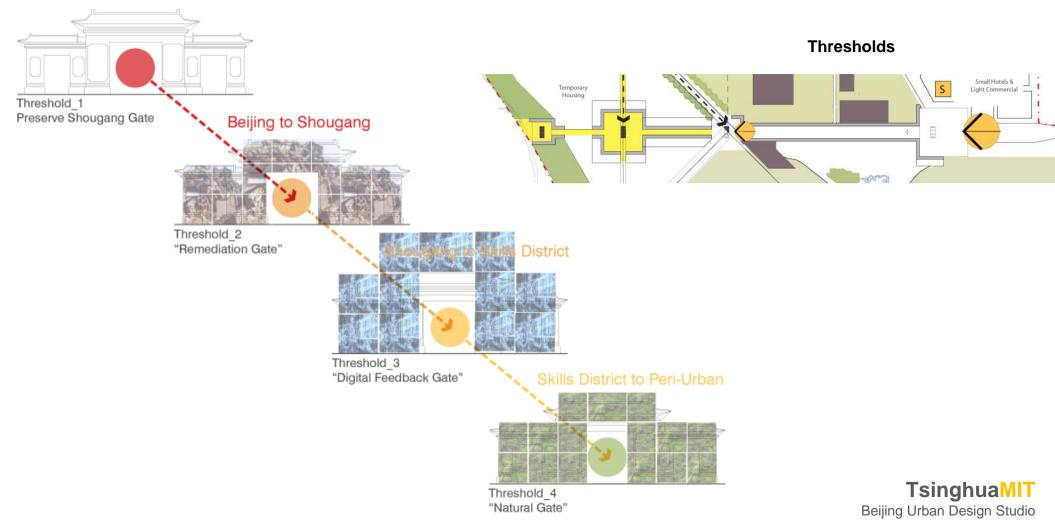
Reaction Phase 3



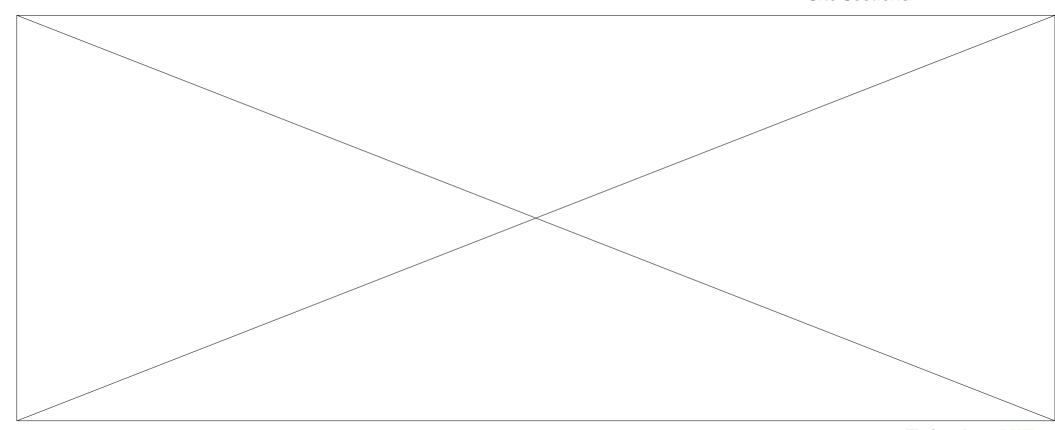


Phase 4: Consolidation

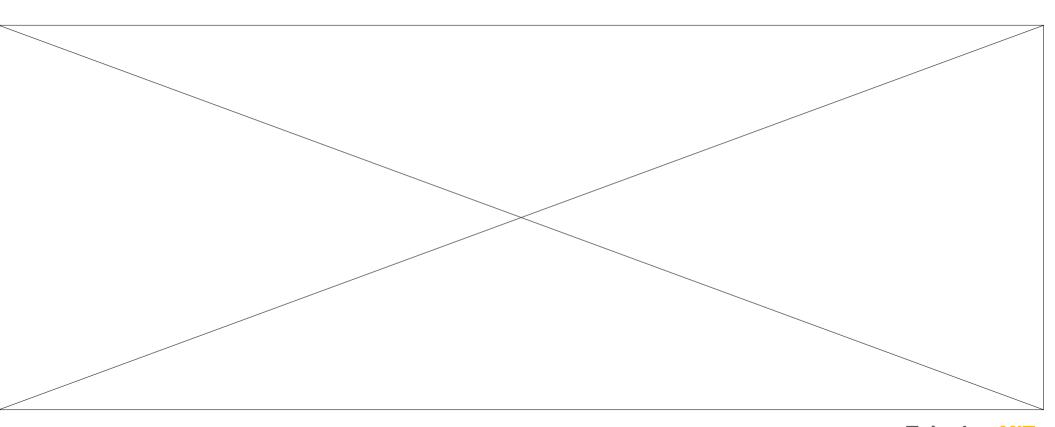
- Housing and commercial/mixed-use structures are infilled around the "skills embassies".
- A locally-scaled green corridor is established through the site
- Intensive housing development and supporting commercial/ mixed-use
- Paths and connections are established across the southern half of the site
- Connections to the river/parkland are also reinforced.
 - The crossing of two grid systems, which was a historic function of the



Site Sections

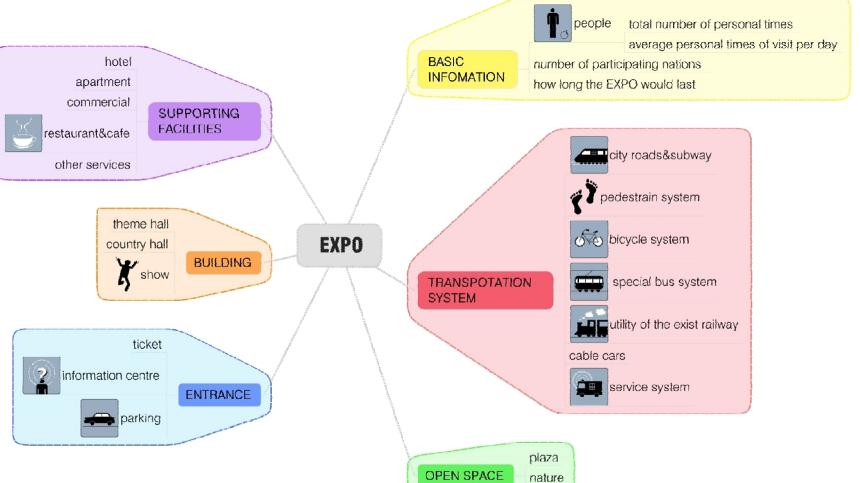


Site Sections





EXPO



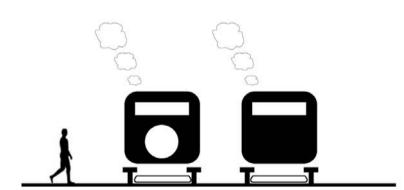
CONSIDERATION OF EXPO





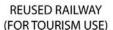








EXISTING RAILWAY (FOR INDUSTRIAL USE)







World Industrial-Innova Exposition initial remediation +

public amenity

Phase





TsinghuaMIT Beijing Urban Design Studio