

## 16.72 Oceanic and International ATC

Prof. R. John Hansman with help from Philippe Bonnefoy, Jonathan Histon, Hayley Davison, Laura Major, Tom Reynolds and others

**MIT International Center for Air Transportation** 

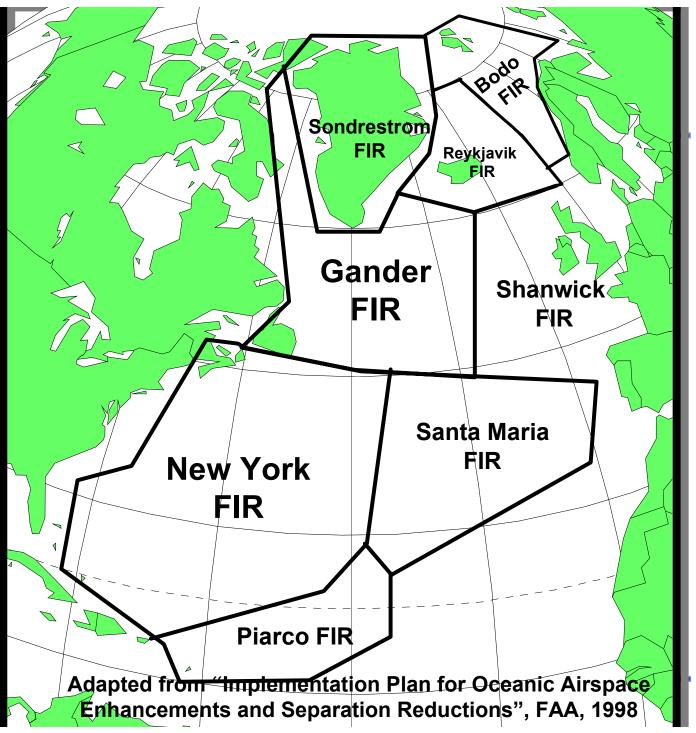


## **Oceanic Attributes**

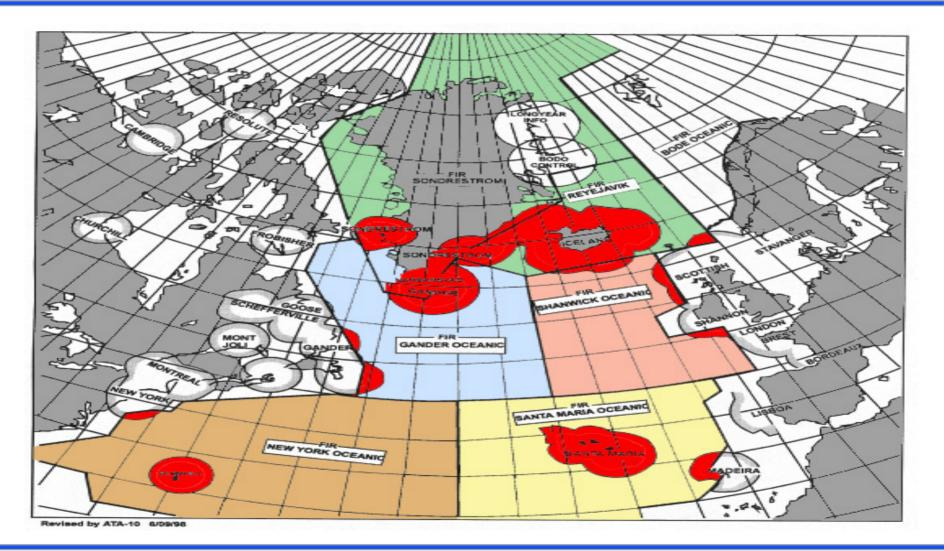
- International
   ICAO Oversight
- Low CNS Performance
- Generally Low Density
- Limited Diversion Opportunities
- Limited Weather Observations



ATLANTIC OCEANIC FLIGHT INFORMATION REGIONS (FIR'S)



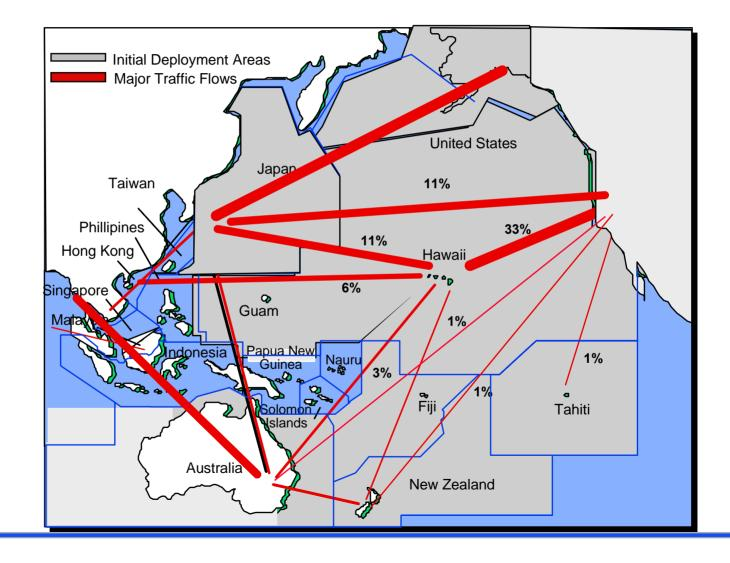




## PACIFIC OCEANIC FLIGHT INFORMATION REGIONS (FIR'S)

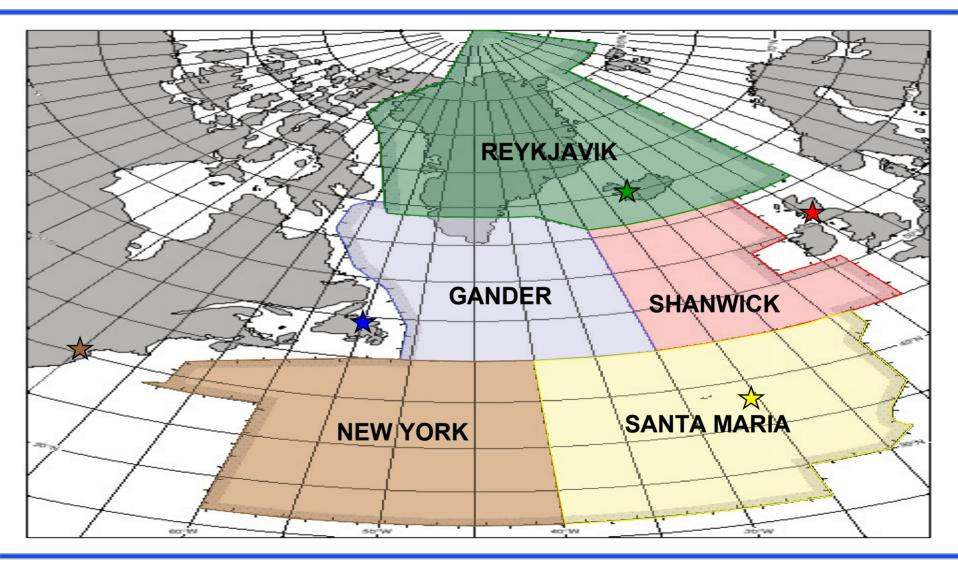
ICAT

FANS Data Link Deployment Areas in Grey



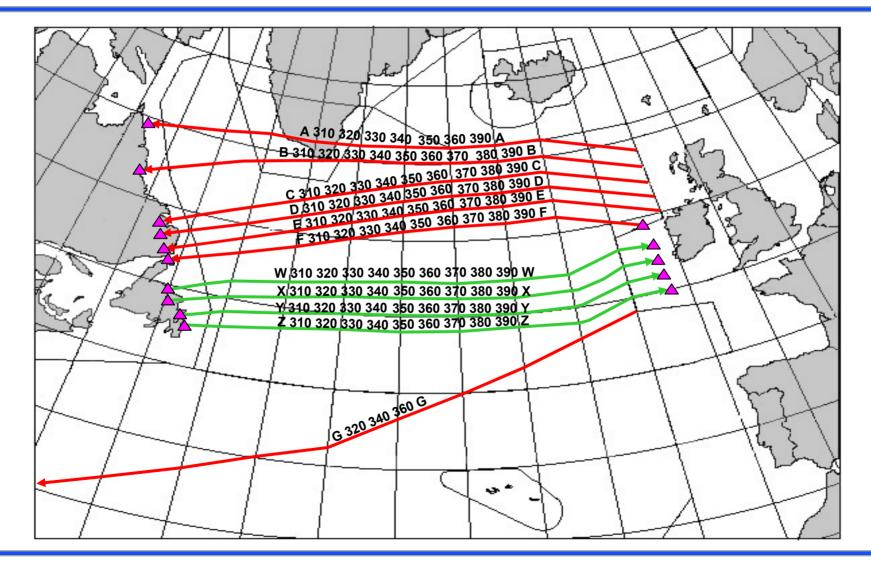


## ATLANTIC OCEANIC AREA CONTROL CENTERS (OACCs)



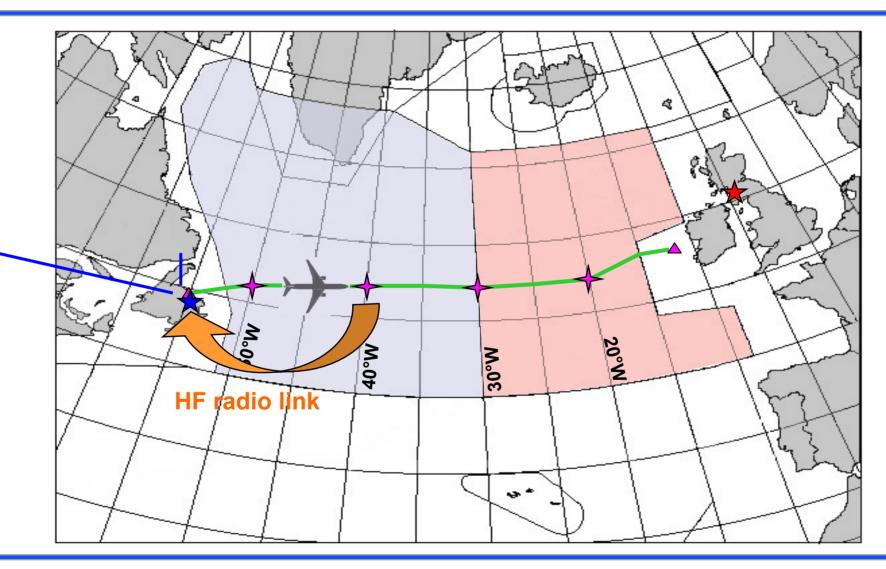


## **NORTH ATLANTIC TRACKS**





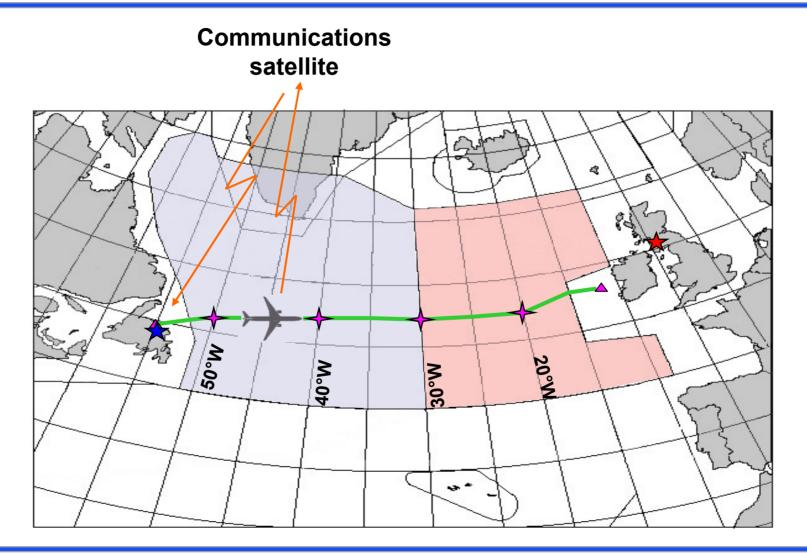
## POSITION REPORT TO OACC EVERY 10° VIA HF RADIO



Ground controller receives position update from each aircraft about once per hour



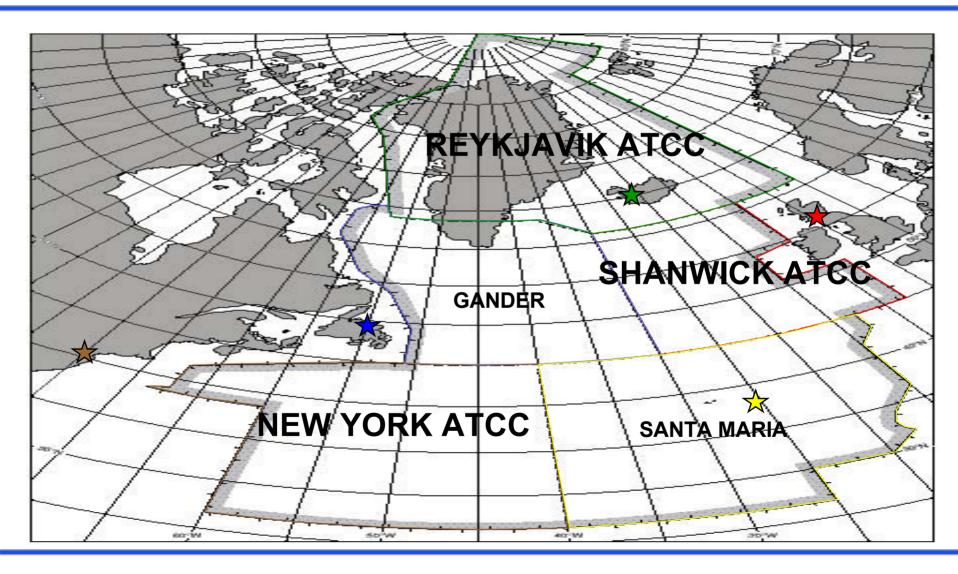
#### PROPOSED FUTURE OCEANIC: STATUS REPORTING TO OACC EVERY FEW MINUTES VIA SATCOM DATALINK



#### Ground controller receives position update from each aircraft about once per hour

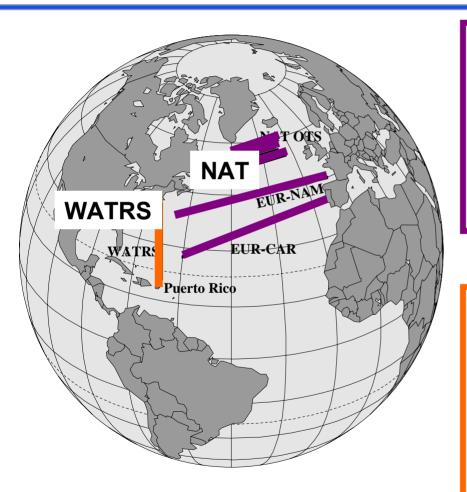


**Overview of Facilities** 





## **ZNY Airspace**



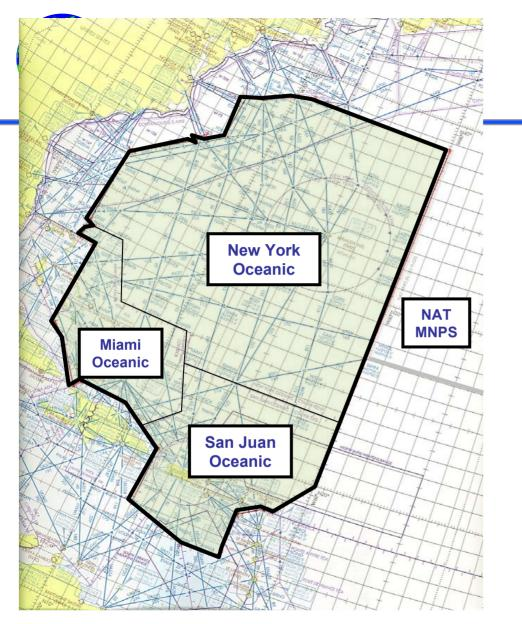
NAT (North Atlantic Traffic):

- Organized Track System (OTS)
- Iberian Peninsula to Caribbean/South America
- Random routes between Europe and North America

WATRS (West Atlantic Route System):

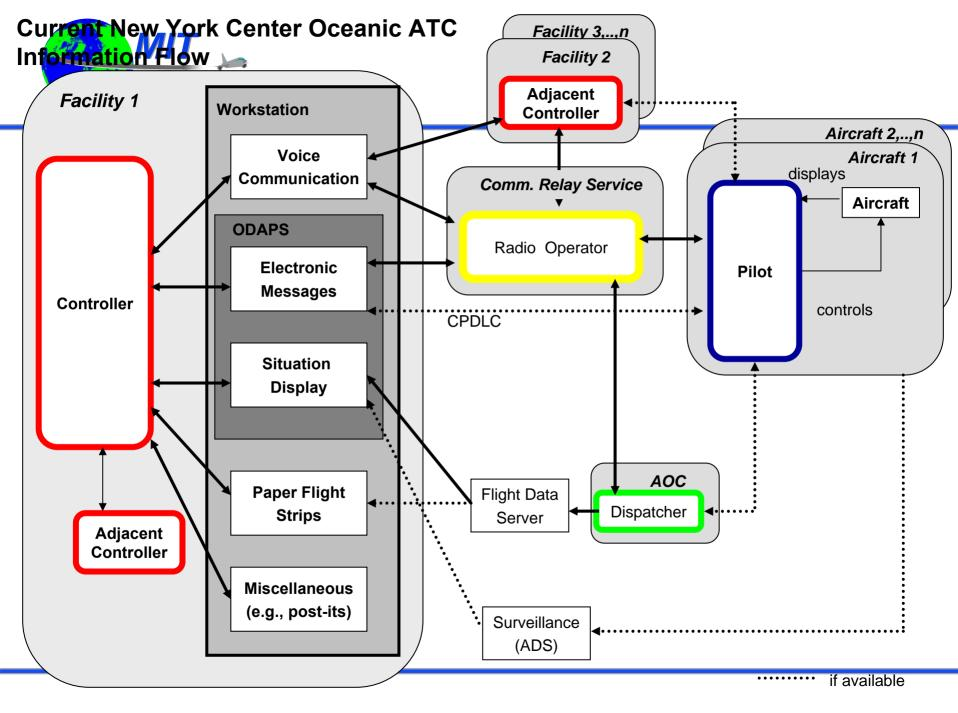
- Complex web of crossing fixed routes
- Heaviest major traffic flow US east coast to Puerto Rico

#### Adapted from "Strategic Plan for Oceanic Airspace Enhancements and Separation Reductions", FAA, 2000



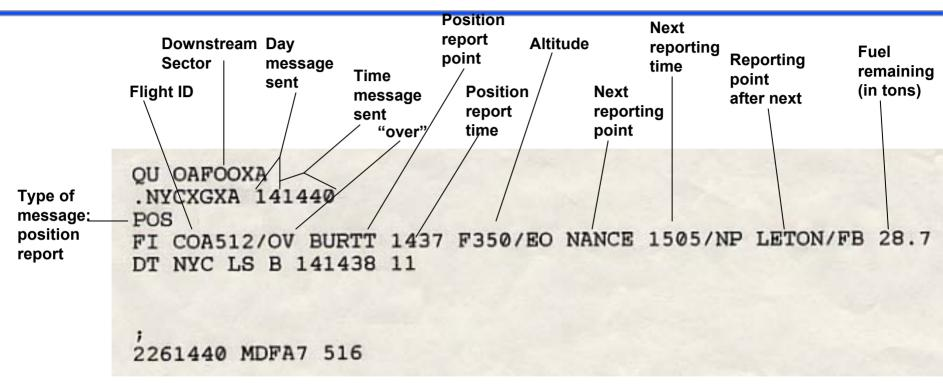
## WATRS Plus Airspace

- Airspace being considered for oceanic lateral separation reduction
- Intended to show general location of WATRS Plus airspace
  Full WATRS coordinates posted at www.faa.gov/ats/ato/watrs.htm



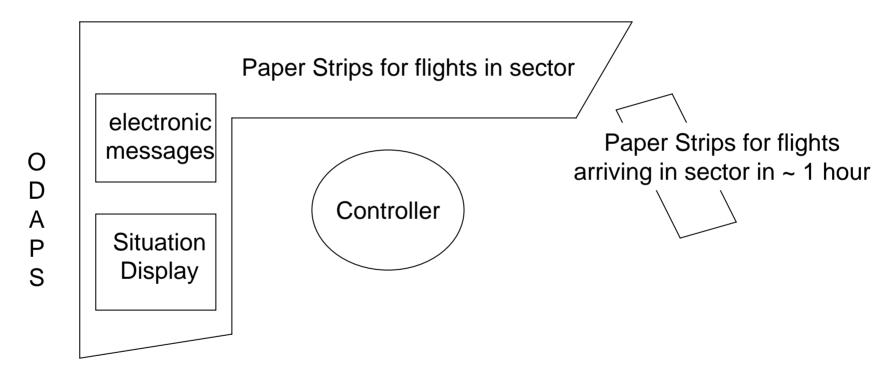


#### WATRS area ARINC message





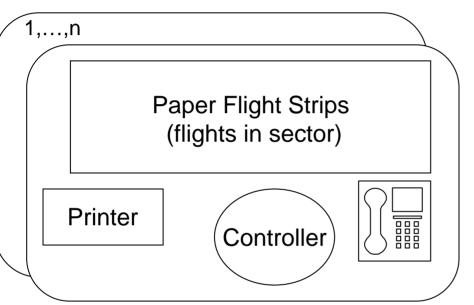
## Workstation: North Atlantic





## **WATRS Workstations**

#### **Sector Controllers**



- Responsible for controlling aircraft in sector
- Communicates with pilot, ARINC, other controllers
- Resolves conflicts using grease pencil and map, because do not have access to Situation Display

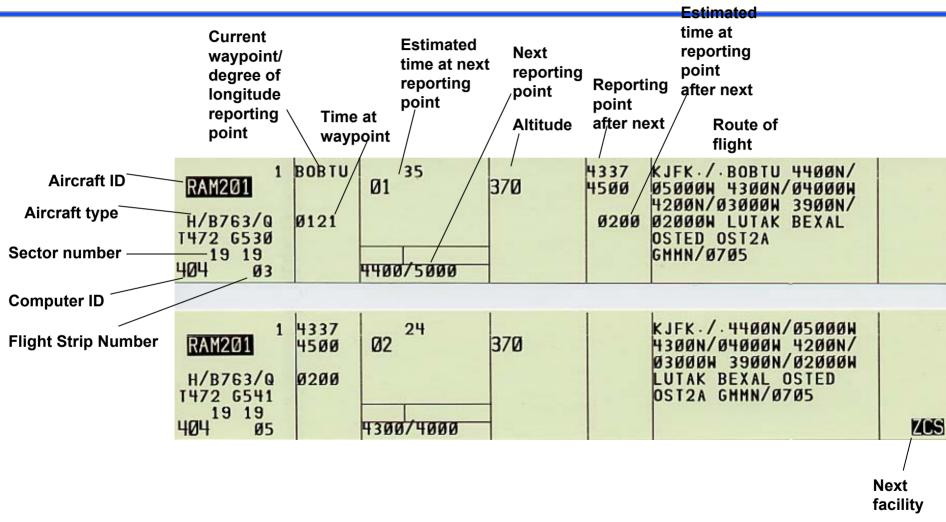
# Datalink<br/>messages Situation<br/>Display Controller

**ODAPS** Controller

- Serve as a "safety net" to sector controllers
- Ensures conflicts alerts are being handled by sector controllers
- Confirm that all messages are received



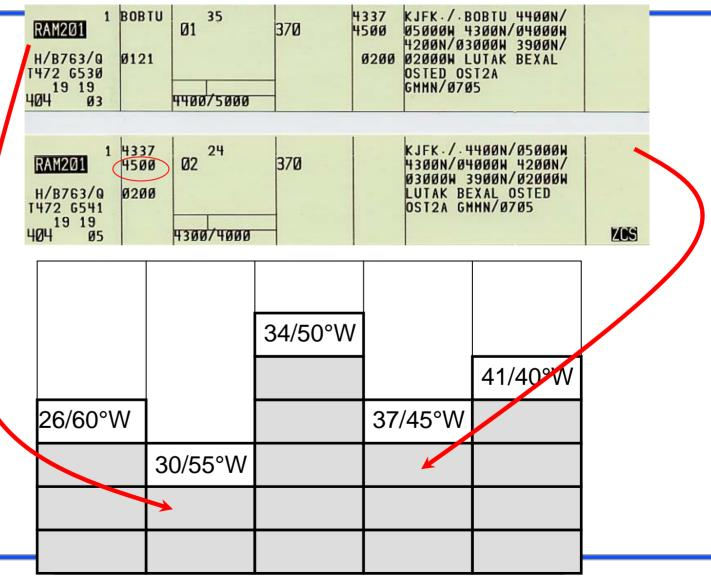
## **NY Oceanic Flight Strip**





## **Flight Strip Organization**

For a single aircraft there will be a flight strip for each longitudinal position on the strip bay that the aircraft traverses (e.g., 4 strips for this aircraft on this strip bay, since it enters at 55°W)





**ATOP-Situation Display** 

#### Comments by Controllers:

- Controllers will use Situation Display instead of strips for separation
- ADS information will be displayed (and have priority over position reports, if there is a discrepancy), but radar information will not be displayed until Build 2
- Can click on multiple aircraft to view distance between them (cannot view time between them)





switched if aircraft is climbing

(Callsign) (Actual Altitude) (Cleared Altitude) (Mach Number)

- can add other information to datablock, such as:
  - ➢ ground speed
  - ➤ sector #
  - ≻…
- Controller will be alerted on datablock when new coordination is received and will be able to click on datablock to receive coordination information
- Datablock will flash when there is a conflict





Based on New Zealand System (changed for sectorization)

Schedule:

- □ Just beginning training of first controllers
- □ Implementation planned for Summer 2004

Changes due to automation:

- Controllers will use spatial Situation Display for separation instead of electronic flight strips (Reasoning: ATOP is more accurate than ODAPS and has more tools to assist controllers)
- □ Automation determines *when* events will occur, as opposed to *where*
- Before Clearances are administered, they are automatically probed and alerts the controller of any conflicts

What procedural changes do you anticipate because of this implementation?

- □ Controllers will be made aware of conflicts further in the future, which will make their coordination more efficient
- □ Moving towards 30nm lateral separation



## **Coordinating Hand-offs**

- Standard Operating Procedures say that hand-offs must be coordinated before the aircraft reaches the boundary of sector
- Letters of Agreement with adjacent facilities more conservatively specify how far in advance hand-offs need to be coordinated with each facility:
  - □ Santa Maria: > 1 hour
  - $\Box$  Monkton: > 1hour
  - □ Gander: > 1 hour
  - □ San Juan: <1 hour, > 45 mins
  - □ Piarco: >45 mins



- Controller is responsible for separating based on CENTER'S ESTIMATE of time at waypoint
- If pilot's estimate is significantly different from center's estimate, controller will ask the pilot for his or her estimate again (if pilot's estimate is > 3 minutes off of center's estimate, controller is required to re-coordinate)
- Controller may adjust center's estimate based on headwind information, however if there is a violation of separation, he will be held responsible based on center's estimate



- Draft route redesign proposal formulated by FAA TF
- •50 75% increase in route options
- •To be presented at NAT/CAR Working Group Meeting September 19 – 21 in Miami





#### How many aircraft can you handle at a time?

- □ Radar: 18-20
- □ Oceanic: ~40
- □ Most ever handled by controller: 65 (could not honor any requests)

#### What is the hardest sector?

- □ radar reduced separation, not as much time as non-radar
- WATRS (as opposed to North Atlantic) traffic is more dense with more crossings
- North Atlantic have to use latitude and longitude coordinates as opposed to the fixes used in WATRS
- □ south sector in WATRS traffic is more random



## North Atlantic Track Planning

- Get major airlines routes (for 8 major city pairs) for the next shift from airline flight plan database
  - write route information into a spreadsheet: degrees of longitude consistent- latitude & altitude for every 10 degree of longitude
- Get computer estimate of track location, based on routes and jet stream - shown in red
  - □ fill into same spreadsheet
- Get Gander's tracks via phone (or Shanwick's tracks for night)
  - Negotiate altitude if certain altitudes are needed for crossings
  - □ Plot Gander's tracks on map with grease pencil
- Choose tracks based on computer estimate and planned flights, more weight placed on major airline routes' flight plans, try to choose between two options
- Tell Gander of planned tracks and negotiate altitudes if Gander requests changes
- Plot next shift's tracks on map with grease pencil for the next shift's supervisor





#### • occur ~1/week

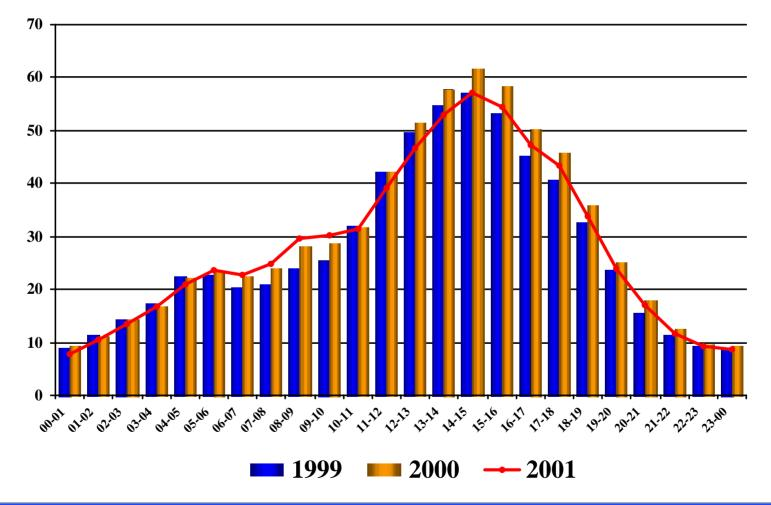
- □ on board medical emergencies (most frequent)
- □ mechanical problems
- □ natural occurrences, e.g., volcanoes



## **Hourly Distribution of Traffic**

Daytime traffic flow: WESTBOUND

#### Nighttime traffic flow: EASTBOUND



Source: Helgi, Chief Controller of Reykjavik ATCC



## **Flight Data Processing System**

#### Limitations cited by controllers:

- window view: cannot get a snapshot overview of strips, have to scroll
- trust:
  - □ new system
  - □ electronic information have to print out paper strips in case of a breakdown
- nuisance warnings: conflict warnings, coordination warnings, etc



## **Electronic Flight Strips**

- Flight strip direction, time, and altitude groupings provide structure-based abstractions for controllers:
  - □ Strip arrangement (position matrix) mimics traffic structure
  - Color represents direction of flight (westbound are turquoise & eastbound are yellow)



## **Situation Display**

- Graphically depicts extrapolation of aircraft path based on flight strip assumptions
- Not utilized as much as expected
- Currently, Iceland's Operating Procedures encourage use of Situation Display to assist in separation, but require that controllers tactically ensure separation using strips
- Controllers in mixed environment have to cognitively integrate nearly continuous information from radar screen with discrete information from Situation Display



## **Emergencies**

#### What are the most difficult emergencies? -

#### 4 responses

- □ emergency decent 2
- □ hijack 2
- □ malfunction 1

#### What do you do with aircraft?

- emergency descent blind transmit all aircraft on the frequency the situation and location of aircraft
- hijack get rid of all traffic in sector and don't accept any new traffic, continue to communicate with aircraft
- flight malfunctions determine location and update it as frequently as possible so that search and rescue can find exact position, or help it to land safely somewhere

#### What are the most common emergencies?

#### – 5 responses

- □ medical emergencies 3
- □ lose engine (~1/month) 2
- □ emergency descent (icing, pressurization) 2
- □ small aircraft lost 1
- $\Box$  run out of fuel 1
- □ overdue aircraft 1

#### What do you do with aircraft?

- medical emergencies accept pilot requests and control aircraft (may need to drop fuel)
- lose engine pilot deems what he must do (follows rules and recommendations)
- aircraft lost send CAA plane out to look for them
- run out of fuel determine fuel amount from flight plan, give advice to pilot and pilot makes final decisions



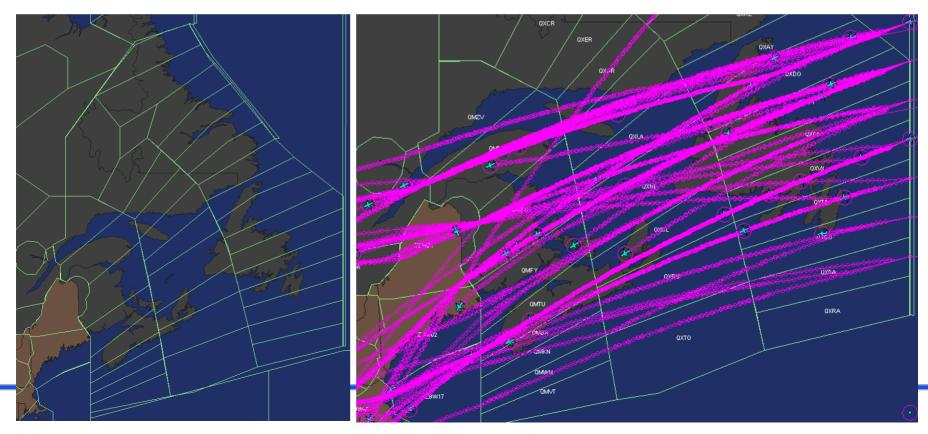
## North Atlantic Tracks Transition Area

May 2001

3:18 p.m.

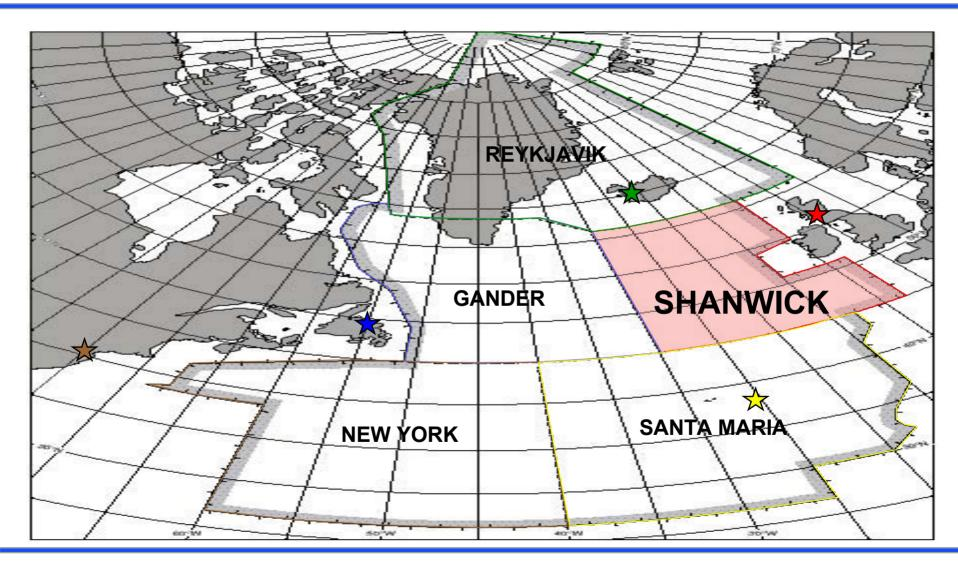
#### Sector Structure

#### **Observed Flows**





#### **Scottish Oceanic Area Control Centre**





**Preswick Oceanic Area** 

Supervisor			Tracks Station	Enroute Controllers Control aircraft once aircraft enter oceanic airspace
Traffic Dispatch Operators modify messages rejected by FDPS	CPDLC Station transcribe datalink requ into FDPS	s ests	Clearance Delivery Operators (CDOs) Receive position reports/requests through VHF & direct call to appropriate planner/controller	Planners Give clearances before entering ocean & perform modifications to clearances before aircraft enter ocean



## **Observations from Shanwick**

#### **Sectorization**

• Unlike other oceanic facilities, Shanwick separates sectors by flight level rather than geographically:

360 and higher 330 and lower 340-350

• Approximately 60 aircraft average per sector

#### Inter-facility Communication

• Automated Data Transfer: all hand-off data sent and received automatically to and from other facilities

#### **Planner Projection**

- Project for conflicts manually, then computer probe clearance
- If aircraft routes are perpendicular, check for conflicts with computer only
  - □ Few N/S routings across tracks
  - Do rough position estimates at 50N & 55N, then estimate E/W position
    - If need to draw aircraft positions spatially, just put aircraft at different altitudes or send N/S aircraft under tracks



- On N/S route through tracks flight must be listed for every track crossed for comparison with other flights on that track
- Controllers commented that spatial conflict was very difficult to visualize on these situations



- SAATS- Shanwick Automated Air Traffic System
- Derivative of the GAATS system at Gander in Canada





- Pacific Organized Track System
- Required Navigation Performance
- Reduced Vertical Separation Minima
- User Preferred Routes
- ATS Inter-Facility Data Communications

Source: Dave Maynard, Oakland ARTCC IOAC Briefing



# Today

- Implementation of Ocean21 System
- ADS Based 50/50
- UPR Dynamic Airborne Reroute Procedure (DARP)
- 10 minute longitudinal separation without MNT
- ADS Based 30/30 Trials in South Pacific
- AIDC 2.0 Implementation

Source: Dave Maynard, Oakland ARTCC IOAC Briefing



- Part Time Initial Daily Use began in June 2004
- Full Time Use began in October 2005

Source: Dave Maynard, Oakland ARTCC IOAC Briefing



## Distance Based Longitudinal Separation

- D50 Longitudinal first applied on Oct. 27, 2004
- 30/30 implemented on Dec. 22, 2005



## User Preferred Routes and Reroutes

- User Preferred Routes in South Pacific began December 2000
- DARPS Trials completed
- Daily User Preferred Reroutes between
   Oakland & Auckland
   Centers supported in July, 2006

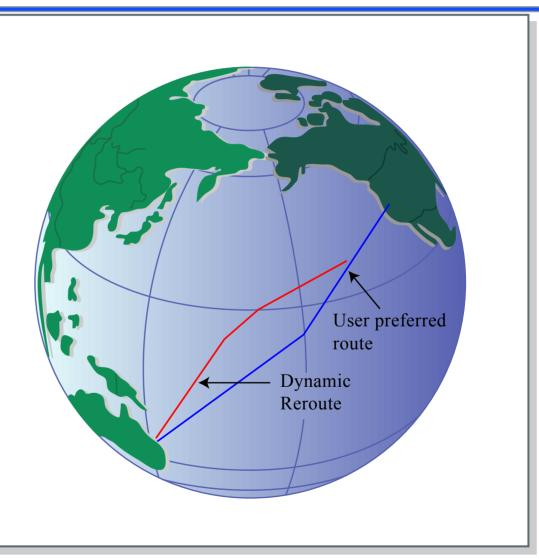


Figure by MIT OCW.







## SOUTHERN PACIFIC FANS-INITIAL IMPLEMENTATION

- Limited operational fleet
   B-747-400
- Limited FIRs
  - □ Sydney □ Auckland oceanic
  - □ Oakland oceanic
- Low density airspace (Order 40 A/C)
- Routing flexibility
- Significant benefits claimed by airlines
- Growth Areas
  - □ Polar Regions
  - □ Asia
  - □ Africa
  - □ South America

## **South Pacific Weather**

